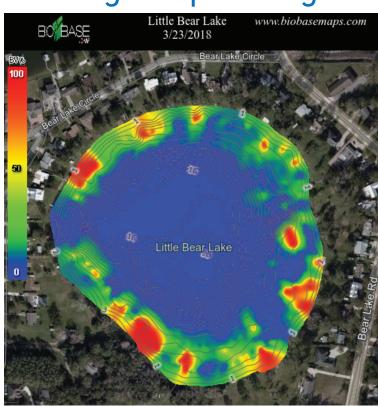


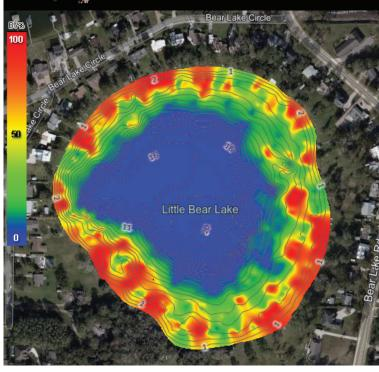


The Newsletter of the Bear Lake Preservation Association, Inc. • December 2020

## Submerged Aquatic Vegetation Mapping of Little Bear Lake







2020 = 18 acres 46% biovolume

There was an increase from 12 surface acres mapped on 3/23/2018 to 18 surface acres mapped this year on 2/25/2020 of Submersed Aquatic Vegetation (SAV) in Little Bear Lake. Also, the biovolume (amount of plants taking up space in the lake) increased from 31% to 46% respectively. 42 carp were introduced into Little Bear Lake in June of 2018. As you can see from the growth in the Biobase maps shown from 2018 to 2020, the 42 carp were not effective and a possible high mortality rate occurred as the size of the carp were small. In 2020, Little Bear Lake was permitted for an additional 84 triploid grass carp and this time larger fish were delivered. Thanks to John Brownlow for arranging for these nice carp, the support of the Little Bear Lake residents and the BLPA for the purchase.

### LAKE ALERT

For up to date info on Damages to Bear Lake from Flushes of Muddy Water See www.blpa.net LAKE ALERT and page 3 in this newsletter.



Carp being released into Little Bear Lake.



Above: Algae named Cyanobacteria.



The market is hot and selling fast. The following is the current information regarding the Bear Lakes

Active Listings
1308 Lake Asher Cir\$325,000
9608 Bear Lake Rd\$550,000
3442 Holliday Av\$700,000
6135 Linneal Beach Dr\$1,300,000
3410 Holliday Av\$1,380,000
•
Pending Sales
3542 Holliday Av540,000
3039 Cecelia Dr\$1,100,000
Sold Listings
3124 Holliday Ave\$1,300,000
10026 Bear Lake Rd\$989,000
9730 Bear Lake Rd\$840,000
6131 Linneal Beach Dr\$715,000
10032 Bear Lake Rd\$585,000
1425 Balmy Beach\$520,000
1960 Bear View Dr\$224,500
5132 Cub Lake Dr\$270,000
2831 Azalea Rd\$272,000
1249 Poinsettia Av\$285,000
3609 Lina Lane\$285,000
1925 Bear View Dr\$305,000
1185 Floral Way\$330,000
5604 Bear Lake Cir\$449,000
6161 Linneal Beach\$505,000
6259 Linneal Beach\$641,000
6091 Linneal Beach\$1,750,000



January 21, 2020, small bear seen roaming along Holliday Avenue and into back yards. The bear spent two nights sleeping at the base of Nancy & Jim Dunn's dock. It nibbled on some berries and bromeliad plant roots.

Stormwater from
the watershed
carries damaging
fertilizers from lawns into
the Bear Lakes feeding
algae which causes poor
clarity and greener lakes.

There is no prize for a fertilized green lawn in the Bear Lakes Watershed.



(Bear, Little Bear, Cub, and Lake Asher)
Post Office Box 162605, Altamonte Springs, FL 32714

### 2020 Board of Directors

### Officers

President	Or. Jay Goebel 407-497-5282
Vice President	Bob Shields
	321-354-4449
Treasurer	
	407-341-4222
Secretary	•
	407-808-2089

#### Directors

Nancy Dunn	407-920-4975
Bill Houston	407-721-0219
Judy Ihrig	407-292-4632
Valarie Kenski	407-869-5637

#### Committees

BLPA Email....Happy Oropeza, 407-446-5859

Ecology .......Nancy Dunn, 407-920-4975

Dr. Jay Goebel, 407-497-5282

Bill Houston, 407-721-0219

Bob Shields, 321-354-4449

Lakewatch......Nancy Dunn, Big Bear 407-920-4975 Jan Brown, Little Bear, 407-295-6739 Margaret Bundy, Cub Lake, 407-497-0295

Kathy Cressman, Lake Asher, 407-467-4383

Membership......All Board of Directors Newsletter.....Judy Ihrig, Advertising, 407-292-4632

Youth Group ....... Sherri Walls, 407-928-8877

### **Board Supporters**

Brian Allen407-580-6979
Jan and Sandy Brown 407-295-6739
Michael & Margaret Bundy 407-399-5605
Susan Burton407-222-3917
Patsy Cumbie 407-886-5588
Denise Fitzgerald 407-296-0079
Buddy Hutson 407-298-3681
Anne and Walt Juergensen 407-299-7147
Mark Leavitt407-578-9993
Sue Parker407-294-6026
Matt Rayl765-437-5118
Sherri Walls407-928-8877

### Oranole Way and SR 441 Construction Project

natural "Significant Channel" of stormwater flows through this formerly wooded 7 acre property. The construction site for Outdoor Living previously served as a natural filtering system with two significant wetlands. It carries stormwater from the west side of SR 441 through a channel system and out into Bear Lake through the Bear Lake canal, as shown in the Bear Chain

of Lakes Hydrologic/Nutrient Budget and Water Quality Management Plan. Cub Lake started receiving the dirty water in July and now has 5' water clarity from the muddy water flowing in from Bear Lake which continues on to the Little Wekiva River.

Construction in the Bear Lakes Watershed during the rainy season rarely turns out good for the Bear Lakes.

The BLPA contacted SJRWMD and EPD in early May to discuss this property and its environmental role to the Bear Lakes. After months of muddy water flushing into Bear Lake, Outdoor Living retained environmental consultants to ensure proper erosion control.

Please go the BLPA Website for additional information and photos under LAKE ALERT.



# www.blpa.net WEBSITE for additional Information on this LAKE ALERT





## Environmental Disaster to Bear Lake and Waterways Downstream

Oranole Way and SR 441 - Outdoor Living Construction Project



Photo shows wetland area at NE corner of the property and Oranole Way. Note the location of the silt fence (underwater) as stormwater rushing through the property, including water from a pond, releases the muddy water flowing over the hay bales, silt fence and over the pavement of Oranole Way



Photo, taken at same time, shows mud flushing a foot high across the street from construction site into this channel along power lines to Bear Lake. Photo taken by Rob Wolford in his pickup truck on Oranole Roadway at the site of this flood. Neighborhood streets received this "flash flood" as they turned into rivers of mud which emptied into the canal, stormdrains and into Bear Lake.



Photo shows mud gushing into the Bear Lake Canal

From the August 10, 2020 rains washed out of the Construction site directly into the channel to the canal

One of the most damaging "blow-outs" of stormwater mud followed a 3-1/2" rain on August 9, 2020, and a 2-1/2" downpour the following early evening of August 10, 2020. Loads of muddy water gushed out of the Outdoor

Living construction property and flushed a foot high across Oranole Way into the channel to Bear Lake. This was just one of eight significant floods caused by heavy rains and insufficient erosion control from early June to the end of September Neighborhood streets received this "flash flood" as they turned into rivers of mud which emptied into the stormdrains and into Bear Lake.

## Another Washout of the Playa Way Drainage Ditch to Bear Lake

istorically sediments continue to fill up the Playa Way drainage ditch system about every three to five years. A plume of sand continues to build out into Bear Lake at Linneal Beach Dr. and Playa Way.

Seminole County re-worked the ditch, placing concrete blocks as berms to slow the flow, filtering and settling the sediments.

Slowing down stormwater flow is the key to treatment by settling and filtering pollutants and sediments along the way, prior to entering a lake.

As the ditches become shallow with sediment buildup, the rains overflow the ditch line and spill out across near by property.

Over the past several years, it continues flush over and fills in the Bear Lake Heights HOA boat ramp. Heavy loads of stormwater flush out of the shallow ditch line and down the ramp area.

The last wash out of dirt into Bear Lake happened over a period of time since Hurricane Irma. Earlier this year the ditch was re-worked by Seminole County Stormwater crews to stabilize the sides and slow

the flows before reaching the lake, as seen in the 2020 photo.

This inflow to Bear Lake needs to be readdressed by the BLPA and Seminole County Watershed Management Division, as the original plans to install an underground retention and nutrient separating system is not possible due to property needed on power line easement was not approved for use.



Wash out of Playa Way Drainage Ditch November 2019

Construction of rock berms along Playa Way drainage ditch slows the rushing stormwater during and after rains. This allows for settling of sediments and filtering out damaging nutrients before the stormwater reaches the lake. Photo taken June 2020



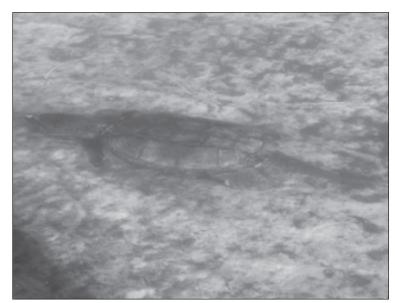


## **Alton Drive Progress Report**


Kim Ornberg, PE, Manager, Watershed Management Division, Seminole County Public Works



■he Alton Drive Pond Retrofit Project – the purpose of this project is/was to improve the efficiency of the existing Alton Drive Pond by converting it into a wet pond (which means it has several feet of water all year round), and installing an innovative bioretention underdrain filtration system that uses aquatic plants and bio-absorptive material (BAM) to provide additional water quality treatment to the original 44 acre drainage basin. The project also reroutes an additional 14 acre basin into the pond that had been discharging directly into Lake Asher, so the pond now treats over 72% of the entire Lake Asher watershed. The BAM used for this project is called Bold & Gold and was developed and patented by the UCF Stormwater Academy. This project improves the quality of both the surface and groundwater in the Bear Lake Chain of Lakes and the Wekiva Springs Basin. It is estimated that the pond now removes nearly 23 pounds of Phosphorus and over 110 pounds of Nitrogen each year. Funding for this project was provided by state grants and the 2014 Penny (Infrastructure) Sales Tax.



Huge Snapping Turtle Spotted In Big Bear Lake Photos taken from the dock at Bunnell Rd. & Bear Lake Rd. Dave & Valerie Hotvedt estimated it to be over 2-1/2 feet from nose to tail. Seen in April 2020



Repair of Cub Lake carp grate



Dirty water flowing in through Cub Lake from Bear Lake (Alert)

## LAKEWATCH and Rainfall Data for the Bear Lakes

LAKE ASHER	CLARITY	ELEVATION	RAINFALL
October 2019	2'	106	7.5
November 2019	2.5′	106.2	1.65
December 2019	3.5′	106	6.1
January 2020	3' 3'	105.9	.8
February 2020	3'	106	3.5
March 2020	3'	105.9	4.9
April 2020	3′	105.9	3.4
May 2020	2.5′	105.9	2.25
June 2020	2'	106	9.2
July 2020	2′	105.8	9.7
August 2020	3.5'	106.2	16
September 2020	3'	106.1	10.7
October 2020	3'	106	12
BEAR LAKE	CLARITY	ELEVATION	RAINFALL
October 2019	7'	103.78	7.5
November 2019	7.5'	103.42	1.65
December 2019	8'	103.72	6.1
January 2020	8'	103.45	.8
February 2020	8.5'	103.7	3.5
March 2020	9'	103.45	4.9
April 2020	9'	103.19	3.4
May 2020	9'	102.94	2.25
June 2020	8'	103.6	9.2
July 2020	8'	103.8	9.7
	6'	103.6	16
August 2020	5'	104	10.7
September 2020	5'	103.86	10.7
October 2020 LITTLE BEAR	CLARITY	ELEVATION	RAINFALL
October 2019	12'	103.93	7.5
November 2019			
	10'	1115 9	1 65
	10'	103.9	1.65
December 2019	N/A	N/A	6.1
December 2019 January 2020	N/A 11'	N/A 103.84	6.1
December 2019 January 2020 February 2020	N/A 11' 10'	N/A 103.84 103.84	6.1 .8 3.5
December 2019 January 2020 February 2020 March 2020	N/A 11' 10' 13'	N/A 103.84 103.84 103.7	6.1 .8 3.5 4.9
December 2019 January 2020 February 2020 March 2020 April 2020	N/A 11' 10' 13' NA	N/A 103.84 103.84 103.7 NA	6.1 .8 3.5 4.9 3.4
December 2019 January 2020 February 2020 March 2020 April 2020 May 2020	N/A 11' 10' 13' NA 11'	N/A 103.84 103.84 103.7 NA 103.4	6.1 .8 3.5 4.9 3.4 2.25
December 2019 January 2020 February 2020 March 2020 April 2020 May 2020 June 2020	N/A 11' 10' 13' NA 11' 10'	N/A 103.84 103.7 NA 103.4 104.1	6.1 .8 3.5 4.9 3.4 2.25 9.2
December 2019 January 2020 February 2020 March 2020 April 2020 May 2020 June 2020 July 2020	N/A 11' 10' 13' NA 11' 10' 11'	N/A 103.84 103.84 103.7 NA 103.4 104.1 103.83	6.1 .8 3.5 4.9 3.4 2.25 9.2 9.7
December 2019 January 2020 February 2020 March 2020 April 2020 May 2020 June 2020 July 2020 August 2020	N/A 11' 10' 13' NA 11' 10' 11'	N/A 103.84 103.84 103.7 NA 103.4 104.1 103.83 104.14	6.1 .8 3.5 4.9 3.4 2.25 9.2 9.7 16
December 2019 January 2020 February 2020 March 2020 April 2020 May 2020 June 2020 July 2020 August 2020 September 2020	N/A 11' 10' 13' NA 11' 10' 11' 10' 7'	N/A 103.84 103.84 103.7 NA 103.4 104.1 103.83 104.14 104.53	6.1 .8 3.5 4.9 3.4 2.25 9.2 9.7 16
December 2019 January 2020 February 2020 March 2020 April 2020 May 2020 June 2020 July 2020 August 2020 September 2020 October 2020	N/A 11' 10' 13' NA 11' 10' 11' 10' 7' 8'	N/A 103.84 103.84 103.7 NA 103.4 104.1 103.83 104.14 104.53 103.91	6.1 .8 3.5 4.9 3.4 2.25 9.2 9.7 16 10.7
December 2019 January 2020 February 2020 March 2020 April 2020 May 2020 June 2020 July 2020 August 2020 September 2020 October 2020 CUB LAKE	N/A 11' 10' 13' NA 11' 10' 11' 10' 7' 8' CLARITY	N/A 103.84 103.84 103.7 NA 103.4 104.1 103.83 104.14 104.53 103.91 ELEVATION	6.1 .8 3.5 4.9 3.4 2.25 9.2 9.7 16 10.7 12 RAINFALL
December 2019 January 2020 February 2020 March 2020 April 2020 May 2020 June 2020 July 2020 August 2020 September 2020 October 2020 CUB LAKE October 2019	N/A 11' 10' 13' NA 11' 10' 11' 10' 7' 8' CLARITY 7'	N/A 103.84 103.84 103.7 NA 103.4 104.1 103.83 104.14 104.53 103.91 ELEVATION 100.5	6.1 .8 3.5 4.9 3.4 2.25 9.2 9.7 16 10.7 12 RAINFALL 7.5
December 2019 January 2020 February 2020 March 2020 April 2020 May 2020 June 2020 July 2020 August 2020 September 2020 October 2020 CUB LAKE October 2019 November 2019	N/A 11' 10' 13' NA 11' 10' 11' 10' 7' 8' CLARITY 7' 7'	N/A 103.84 103.84 103.7 NA 103.4 104.1 103.83 104.14 104.53 103.91 ELEVATION 100.5 100.4	6.1 .8 3.5 4.9 3.4 2.25 9.2 9.7 16 10.7 12 RAINFALL 7.5
December 2019 January 2020 February 2020 March 2020 April 2020 May 2020 June 2020 July 2020 August 2020 September 2020 CUB LAKE October 2019 November 2019 December 2019	N/A 11' 10' 13' NA 11' 10' 11' 10' 7' 8'  CLARITY 7' 8'	N/A 103.84 103.84 103.7 NA 103.4 104.1 103.83 104.14 104.53 103.91 ELEVATION 100.5 100.4 100.4	6.1 .8 3.5 4.9 3.4 2.25 9.7 16 10.7 12 <b>RAINFALL</b> 7.5 1.65 6.1
December 2019 January 2020 February 2020 March 2020 April 2020 May 2020 June 2020 July 2020 August 2020 September 2020 October 2020 CUB LAKE October 2019 November 2019 January 2020	N/A 11' 10' 13' NA 11' 10' 11' 10' 7' 8' CLARITY 7' 7' 8' 10'	N/A 103.84 103.84 103.7 NA 103.4 104.1 103.83 104.14 104.53 103.91 ELEVATION 100.5 100.4 100.4 100.0	6.1 .8 3.5 4.9 3.4 2.25 9.7 16 10.7 12 <b>RAINFALL</b> 7.5 1.65 6.1
December 2019 January 2020 February 2020 March 2020 April 2020 May 2020 June 2020 July 2020 August 2020 September 2020 October 2020 CUB LAKE October 2019 November 2019 January 2020 February 2020	N/A 11' 10' 13' NA 11' 10' 11' 10' 7' 8' CLARITY 7' 7' 8' 10' 11'	N/A 103.84 103.84 103.7 NA 103.4 104.1 103.83 104.14 104.53 103.91 ELEVATION 100.5 100.4 100.4 100.0 100.2	6.1 .8 3.5 4.9 3.4 2.25 9.7 16 10.7 12 <b>RAINFALL</b> 7.5 1.65 6.1 .8
December 2019 January 2020 February 2020 March 2020 April 2020 May 2020 June 2020 July 2020 August 2020 September 2020 October 2020 CUB LAKE October 2019 November 2019 January 2020 February 2020 March 2020	N/A 11' 10' 13' NA 11' 10' 11' 10' 7' 8' CLARITY 7' 7' 8' 10' 11' 8'	N/A 103.84 103.84 103.7 NA 103.4 104.1 103.83 104.14 104.53 103.91 ELEVATION 100.5 100.4 100.0 100.2 99.9	6.1 .8 3.5 4.9 3.4 2.25 9.2 9.7 16 10.7 12 RAINFALL 7.5 1.65 6.1 .8 3.5 4.9
December 2019 January 2020 February 2020 March 2020 April 2020 May 2020 June 2020 July 2020 August 2020 September 2020 October 2020 CUB LAKE October 2019 November 2019 January 2020 February 2020 March 2020 April 2020	N/A 11' 10' 13' NA 11' 10' 11' 10' 7' 8' CLARITY 7' 7' 8' 10' 11' 8' 8'	N/A 103.84 103.84 103.7 NA 103.4 104.1 103.83 104.14 104.53 103.91 ELEVATION 100.5 100.4 100.4 100.0 100.2 99.9 99.7	6.1 .8 3.5 4.9 3.4 2.25 9.2 9.7 16 10.7 12 RAINFALL 7.5 1.65 6.1 .8 3.5 4.9 3.4
December 2019 January 2020 February 2020 March 2020 April 2020 May 2020 June 2020 July 2020 August 2020 September 2020 October 2020 CUB LAKE October 2019 November 2019 December 2019 January 2020 February 2020 March 2020 April 2020 May 2020	N/A 11' 10' 13' NA 11' 10' 11' 10' 7' 8' CLARITY 7' 7' 8' 10' 11' 8' 8' 7'	N/A 103.84 103.84 103.7 NA 103.4 104.1 103.83 104.14 104.53 103.91 ELEVATION 100.5 100.4 100.4 100.0 100.2 99.9 99.7 99.7	6.1 .8 3.5 4.9 3.4 2.25 9.2 9.7 16 10.7 12 RAINFALL 7.5 1.65 6.1 .8 3.5 4.9 3.4 2.25
December 2019 January 2020 February 2020 March 2020 April 2020 May 2020 June 2020 July 2020 August 2020 September 2020 October 2020 CUB LAKE October 2019 November 2019 December 2019 January 2020 February 2020 March 2020 April 2020 June 2020 June 2020	N/A 11' 10' 13' NA 11' 10' 11' 10' 7' 8' CLARITY 7' 7' 8' 10' 11' 8' 8' 7' 8'	N/A 103.84 103.84 103.7 NA 103.4 104.1 103.83 104.14 104.53 103.91 ELEVATION 100.5 100.4 100.4 100.0 100.2 99.9 99.7 99.7 100.0	6.1 .8 3.5 4.9 3.4 2.25 9.2 9.7 16 10.7 12 RAINFALL 7.5 1.65 6.1 .8 3.5 4.9 3.4 2.25 9.2
December 2019 January 2020 February 2020 March 2020 April 2020 May 2020 June 2020 July 2020 August 2020 September 2020 October 2020 CUB LAKE October 2019 November 2019 December 2019 January 2020 February 2020 March 2020 April 2020 May 2020 June 2020 July 2020	N/A 11' 10' 13' NA 11' 10' 11' 10' 7' 8' CLARITY 7' 7' 8' 10' 11' 8' 8' 7' 8' 7'	N/A 103.84 103.84 103.7 NA 103.4 104.1 103.83 104.14 104.53 103.91 ELEVATION 100.5 100.4 100.0 100.2 99.9 99.7 99.7 100.0 100.6	6.1 .8 3.5 4.9 3.4 2.25 9.2 9.7 16 10.7 12 RAINFALL 7.5 1.65 6.1 .8 3.5 4.9 3.4 2.25 9.2
December 2019 January 2020 February 2020 March 2020 April 2020 May 2020 June 2020 July 2020 August 2020 September 2020 October 2020 CUB LAKE October 2019 November 2019 December 2019 January 2020 February 2020 March 2020 April 2020 May 2020 July 2020 August 2020 August 2020 August 2020 August 2020	N/A 11' 10' 13' NA 11' 10' 11' 10' 11' 10' 7' 8' CLARITY 7' 8' 10' 11' 8' 8' 7' 8' 7' 6'	N/A 103.84 103.84 103.7 NA 103.4 104.1 103.83 104.14 104.53 103.91 ELEVATION 100.5 100.4 100.4 100.0 100.2 99.9 99.7 99.7 100.0 100.6 101.1	6.1 .8 3.5 4.9 3.4 2.25 9.2 9.7 16 10.7 12 RAINFALL 7.5 1.65 6.1 .8 3.5 4.9 3.4 2.25 9.2 9.7 16
December 2019 January 2020 February 2020 March 2020 April 2020 May 2020 June 2020 July 2020 August 2020 September 2020 October 2020 CUB LAKE October 2019 November 2019 December 2019 January 2020 February 2020 March 2020 April 2020 May 2020 June 2020 July 2020	N/A 11' 10' 13' NA 11' 10' 11' 10' 7' 8' CLARITY 7' 7' 8' 10' 11' 8' 8' 7' 8' 7'	N/A 103.84 103.84 103.7 NA 103.4 104.1 103.83 104.14 104.53 103.91 ELEVATION 100.5 100.4 100.0 100.2 99.9 99.7 99.7 100.0 100.6	6.1 .8 3.5 4.9 3.4 2.25 9.2 9.7 16 10.7 12 RAINFALL 7.5 1.65 6.1 .8 3.5 4.9 3.4 2.25 9.2



## SPRING RUN VETERINARY HOSPITAL

JAY GOEBEL, DVM

(407) 862-7579 • Fax: (407) 862-7016 833 State Road 434 • Altamonte Springs, FL 32714



Operated by a subsidiary of NRT LLC

SUSAN A. BURTON, P.A. REALTOR® RELOCATION SPECIALIST


407.682.1214 DIRECT 407.222.3917 CELL 800.669.5565 TOLL FREE saburton@bellsouth.net www.floridamoves.com/susan.burton





RESIDENTIAL REAL ESTATE

2160 W HWY 434, SUITE 100 LONGWOOD, FL 32779



Krogman Homes INC.

Custom Green Builders

Raymond R. Krogman

Office: (407) 291-2375 Cell: (407) 810-0952 Fax: (407) 447-4465

Ray@KrogmanHomes.com www.KrogmanHomes.com

#CB CO18315

10026 Bear Lake Road · Apopka, FL 32703





Mobile Boat and Jet Ski Repairs

Coert Voorhees • Full service boat repair • Phone 407-474-4225
info@KeyLimeMarine.com • Visit us at 937 Stagg RD Winter Garden, FL 34787

### Repairs by Certified Technician





407-718-6178

D 1 . D C 11

Ready to Buy or Sell a business? Call for a FREE business evaluation!

Paul N. Ihrig
Business Broker

pihrig@tworld.com • tworld.com/paulihrig



## St. Andrews Presbyterian Church

9913 Bear Lake Road • Apopka, FL 407-293-6802 • Worship: 9:30 am Sunday School: 10:30 am

## Gene Lindsey



e recently lost one of or valued neighbors, Gene Lindsey. Through the years Gene always stepped up when BLPA needed him. Below are three major battles he had organized and led. Each time our neighbors were doubtful and thought we could not do it, but with Gene's determination, encouragement and the time and effort he put into each battle, the community was able to achieve its objectives. He will always be remembered for his service and will be greatly missed.

1) In early 1996, when Gene heard about the plan of the Center for Drug Free Living to use the former Citrus Central property on the corner of Oranole and South Orange Blossom Trail, he mobilized the neighbors to fight the perceived threat to the residents' lives and properties. He organized a group of residents of two counties and worked with Atty. Frank McMillan to form the Bear Lake Area Coalition, Inc. (BLAC). It became a 3-member, non-profit corporation with no voting members and no election of officers. He named Carl Fielder, Mark Leavitt and himself as Board of Direc-

tors, appointing Carl Fielder as titular president and Mark Leavitt as vice-president. In August 1996, the Center for Drug Free Living decided not to proceed with the purchase, lease or other use of the subject property.

2) In November 2009, Gene obtained signatures/ permission from all 173 lakefront property owners to get a state permit to acquire 3,000 Triploid carp fish and



have them legally released into Bear Lake to eat the hydrilla and eel grass weeds that were destroying the lake and to control future growth of the unwanted weeds. In December 2009, he was granted a permit to import, possess and release up to 3000 triploid grass carp into Bear Lake. In March 2017, he was able to get approval of restocking another 600 triploid grass carp.

3) In March 2016, when Gene heard about a developer's plan to build a 300-occupant apartment complex next to our neighborhood of low-density properties, he arranged a meeting of homeowners directly affected by the apartment, specifically those behind the proposed complex. He provided the residents with documents that were used by BLAC in stopping the "Bear Lake Jail" and gave them some advice on what to do to stop the apartment. He also suggested that the organization be named BLAC II. Because of his health problems, he decided not to get involved directly, although he became a Director Emeritus and got so involved after all. BLAC II succeeded in stopping the apartments.

BEAR LAKE
Preservation Association

(Bear, Little Bear, Cub, and Lake Asher)

### BLPA 2021 DONATION FORM/ CHANGE OF CONTACT INFORMATION

BLPA, PO Box 162605, Altamonte Springs, FL 32716-2605

Please make your check payable to "BLPA":

\$85.00......Requested Donation-BLPA Contributor \$50.00.....Requested Donation - BLPA Senior (62+)

	our payment to BLPA, PC contribute or make donc ccount, or PayPal, just go	ations online by using a	credit card,	
PLEASE CHECK: 🗖 New Contrib	outor(s) 🗖 Current Contribute	or(s) 🗖 Change of Contrib	outor(s) Contact Information	
Name(s)	Date			
Address 1	City		State/Zip	
Mailing Address	City		State/Zip	
Home Phone	Cell 1	Cel	12	
Email 1	Email 2	2		
CHECK AN OPTION BELOW FOR A BOARD National Serve as a Board Representative I prefer to be contacted by:	☐ Serve as a Board Suppo	orter $\square$	Serve on a Current Committee	

The BLPA is a 501(c)(3) tax exempt organization. An IRS approved receipt will be provided to you for your records. No goods or services are offered in exchange for this donation. None of your personal or financial information is ever shared with others. A COPY OF THE OFFICIAL REGISTRATION AND FINANCIAL INFORMATION OF THE BLPA MAY BE OBTAINED FROM THE DIVISION OF CONSUMER SERVICES BY CALLING 1-800-HELP-FLA (435-7352) TOLL-FREE WITHIN THE STATE. REGISTRATION DOES NOT IMPLY ENDORSEMENT, APPROVAL, OR RECOMMENDATION BY THE STATE.

### So sorry but no formal BLPA boat parade planned this year.




Sunrise on Little Bear Lake



Asher, Bear, Little Bear, Cub Lakes

PO Box 162605 Altamonte Springs, FL 32716



My Pot of Gold



Bear Lake Canal neighbors gathered in April to Social Distance and....to get fresh air and have conversations.



### **LAKE ALERT**

For up to date Info on Damages to Bear Lake from Flushes of Muddy Water See www.blpa.net

Cleaning out your shore line can be therapeutic... go to www.BLPA.net to read the whole article. Removal methods of algae.







